

GARY D. KAISER
R.P.L.S. ORE. 803
C.W.R.E. ORE. 73

KAISER SURVEYING
19440 HIGHWAY 62
EAGLE POINT, OREGON 97524

PHONE
SHADY COVE (541) 878-3995
FAX (541) 878-3995

SURVEY NO. 16409

SURVEY NARRATIVE TO COMPLY WITH O.R.S. 209.250

SURVEY FOR: MIKE CARPENTER
C/O PHIL TALLMAN
P.O. BOX 240
SHADY COVE, OR 97539

SURVEY BY: KAISER SURVEYING
19440 HWY. 62
EAGLE POINT, OR 97524



LOCATION: NE¼ of Section 21, T.34S., R.1W.,
W.M., City of Shady Cove, Jackson
County, Oregon

BASIS OF BEARINGS: Filed Survey No. 14780 (Kee Lane)

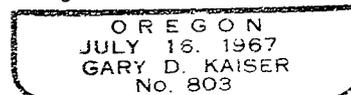
DATE: October 12, 1999

PURPOSE: Property-line-adjustment survey
adjusting the common boundary of
previously surveyed tracts. Also
prepared descriptions of the
adjusted tracts.

PROCEDURE: The boundaries of the two properties
were monumented on Filed Survey Nos. 14780 and 15396. The
new adjusted boundary was monumented per the client's
direction and the City approval using monuments set or shown
on Filed Survey Nos. 14780 and 15396 for control.



J. D. K.



EXP 6-30-00